

LEGEND

Mown grass

Indigenous planting areas

Concrete access path

() Compacted toppings path

Existing informal gravel carpark

Park signage

Proposed indigenous tree

Existing tree

Possible future revegetation area

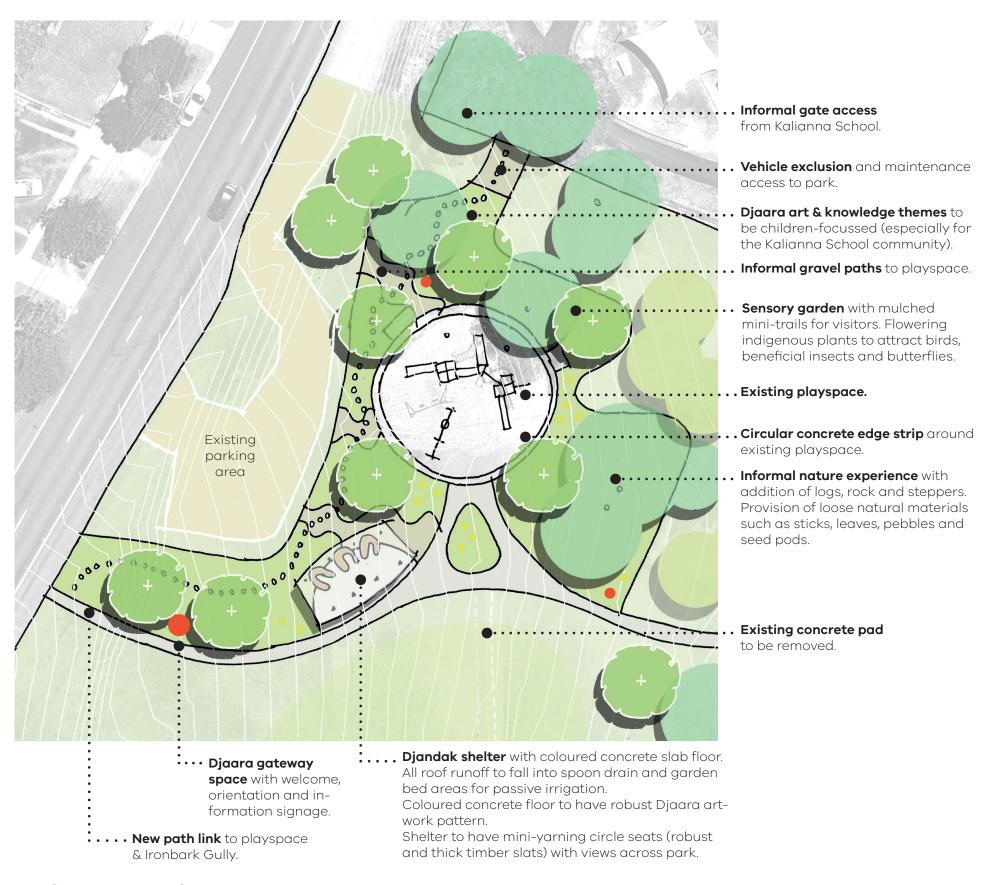
KEY

- (1) Djaara Mayam (Shelter)
- ig(2ig) Vehicle exclusion logs, rocks & bollards
- (3) Existing playspace
- (4) Access paths
- (5) Connecting path to Ironbark Gully Trail
- (6) Yarning circle
- 7 Planted mound with 18 standing stones
- 8 Existing concrete pitch
- (9) Existing mound
- 10) Maintenance vehicle access
- (11) Open grassy space
- (12) Existing ironbark forest
- (13) Possible future revegetation
- (14) Kalianna school gate
- Djaara gateway space with welcome, orientation and information signage.









Gentle mound using: .. Semi-circular yarning circle (5m diameter) with curved existing site topsoil seat. Robust & thick timber with indigenous woodland plantings. slats on in-situ coloured concrete plinth with robust

Coloured concrete: paving circle with robust Djaara artwork pattern.

Djaara artwork pattern in formwork.

:... 18 No. Djaara selected and locally sourced stone boulders securely fixed into existing earth to represent Apical ancestors.

2. Yarning Circle Plan


1. Playspace Plan

LANDSCAPE CONCEPT PLAN

DWG 3A_23350_LSK02_E Landscape Concept Plan SCALE 1:200 @A3 12.11.2024 PW








ARTIST IMPRESSION ONLY







ARTIST IMPRESSION ONLY







ARTIST IMPRESSION ONLY



